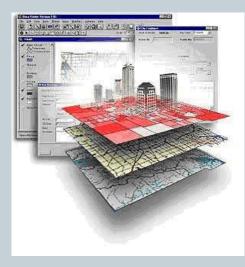
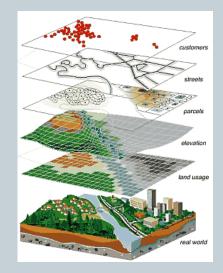
DRAXIS Environmental Technology Ideas, Solutions, Projects

DRAXIS ENVIRONMENTAL TECHNOLOGIES SA





Evagelos Kosmidis, PhD– kosmidis@draxis.gr – Skype: vageliskos

Company ID

- Legal Form: S.A.
- Year of Establishment: 2000 (Trademark from 1998)
- Location: Thessaloniki
- No of Employees: 12
- Annual Turnover: ~1M €
- Exports: ~30% of Annual Turnover
- Spin out Company: Dotsoft SA
- International Partnerships:



Activities

Environmental Software and Databases

- Problem identification
- Solution Development
- Product Integration

• Environmental Impact Assessment and Consulting.

- o Government,
- o Industries, Individuals,

• Geographic Information Systems (GIS)

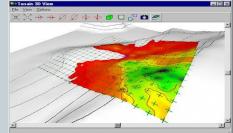
- Decision Support Systems
- Full map integration

Environmental Software

Draxis provides development and integration services in:

- Environmental Decision Support Systems
- Environmental Databases
- Environmental Simulation models
- Web and mobile applications for environmental measurements monitoring
- provision of multi channel digital services such as: information diffusion and alert
- Digital sensor development (Arduino)
- Work flow systems for licensing.



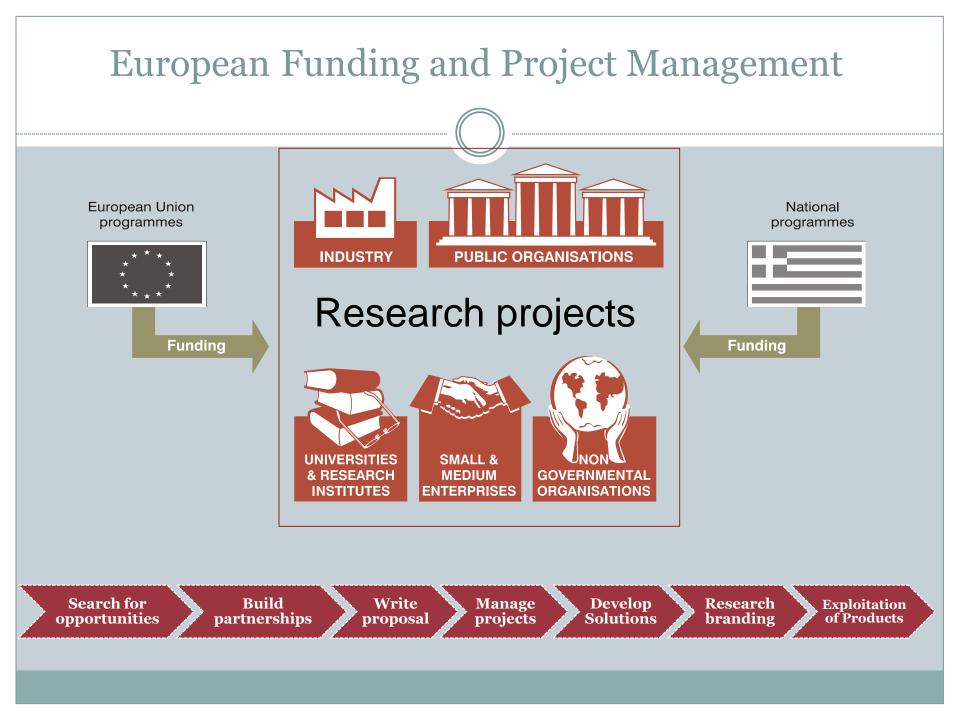


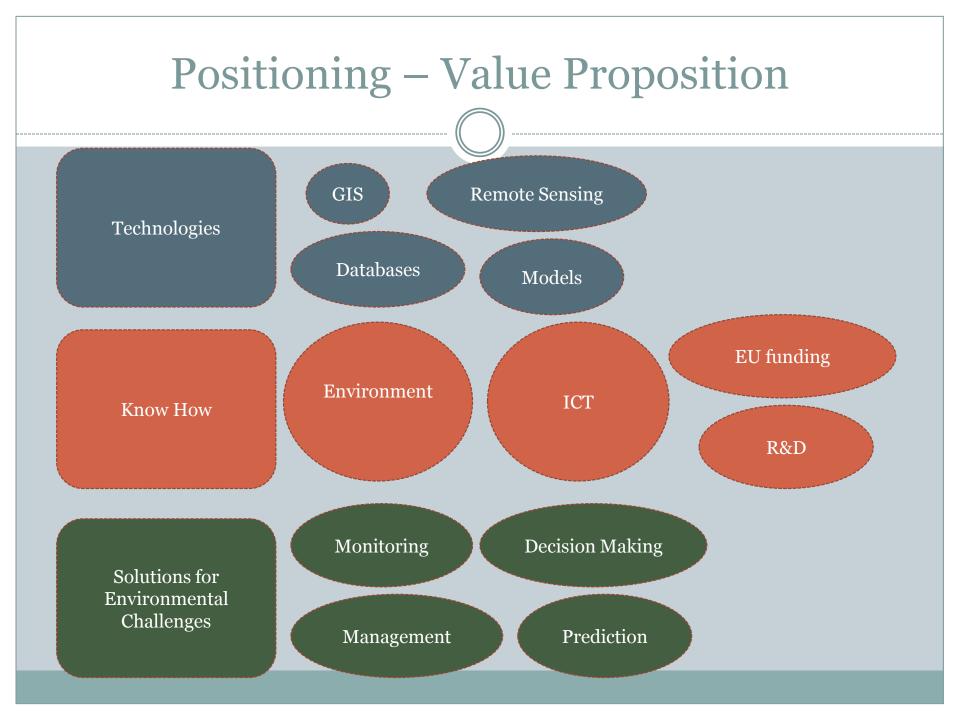
Geographic Information Systems - GIS

- Design and Development of geodatabases
- Development of web GIS applications
- Development, Customization

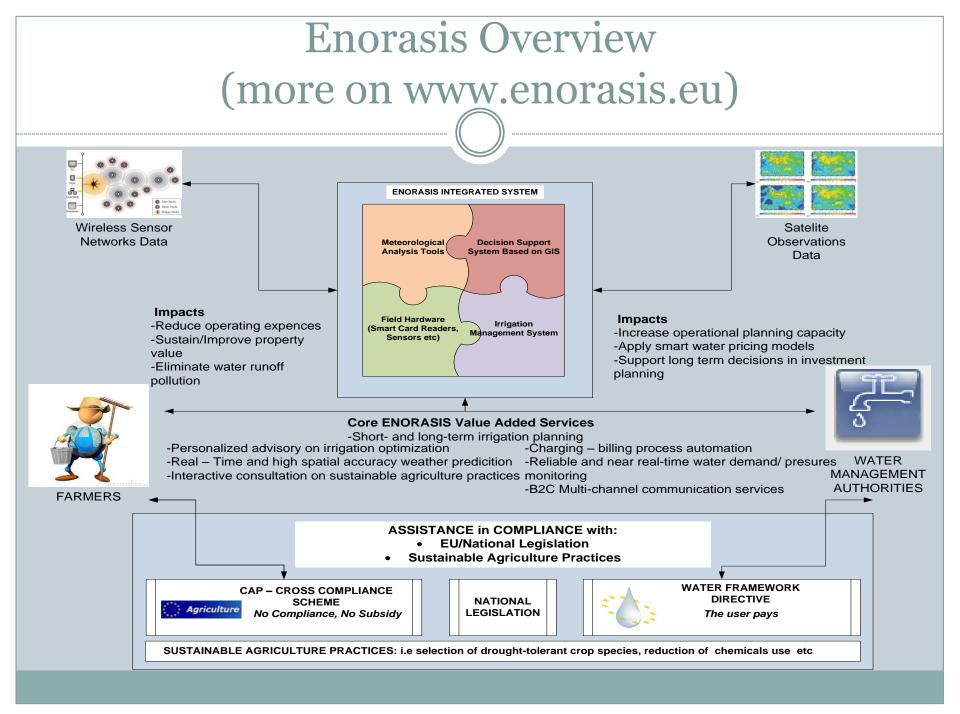


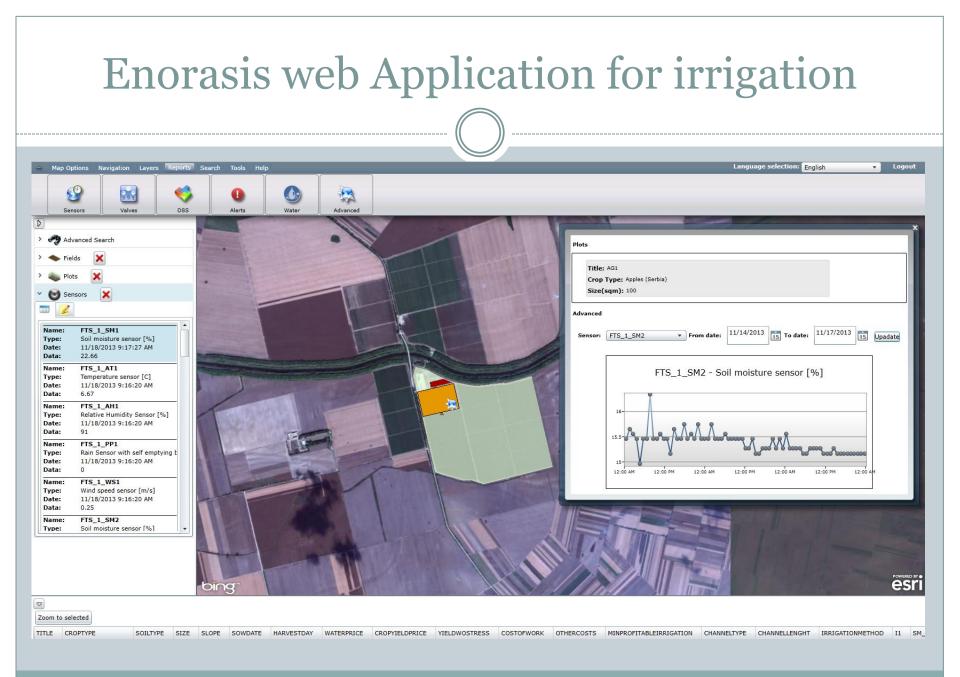
- Integration of GIS applications in various fields (i.e. environment, transport, urban planning, culture etc)
- Development of spatial models for risk assessment
- Design and development of decision support applications for water management authorities.
- Remote sensing applications
- Development / Process of digital maps





Flagship Projects -1 **ENORASIS** "Environmental Optimization of IRrigAtion Management with the Combined uSe and Integration of High PrecisIon Satellite Data, Advanced Modeling, Process Control and Business Innovation"/ FP7/ ENV **Coordinator** ENORASIS Ongoing





Flagship Projects -2

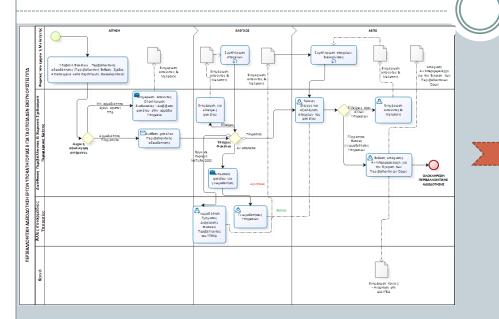
eEnviPer "A single multi-purpose SOA platform that delivers environmental permissions services through the cloud of e-Government services and applications"

<u>Coordinator</u>



Ongoing

eEnviper Overview (more on www.eenviper.eu)



Project / Activity information	
Application Reference Number	4- 31.01.2013
Project Title	Εγκατάσταση Μικρού Υδροηλεκτρικού Σταθμού (ΜΥΗΣ) της εταιρείας DRAXIS A.E., ισχύος 0,99 MW και μήκους αγωγού 2000 m, στην θέση «», του Δ, στην Περιφερειακή Ενότητα
Submission date	31/01/2013
Request Type	Submission
Category	B without Standard Environmental Conditions
Project / Activity Type	Group 2
Projects / Activities in 'Project type' group	Project 3
Owner	Evangelos Kosmidis
	offices
Position on the map	
Position on the map	Pro Arman
	in the second se
	Versiliens Versiliens Vanderens Vanderens Vanderens Vanderens Vanderens Vanderens Vanderens Vanderens
Coogle	Versiliens Versiliens Vanderens Vanderens Vanderens Vanderens Vanderens Vanderens Vanderens Vanderens
Toget / Activity files (cick filesame	Versions Versions Versions Versions Versions Versions Versions Versions Versions



ts, approvals, licence

The project/activity is open for consultation until 20/02/2013. View the project/activity consultation

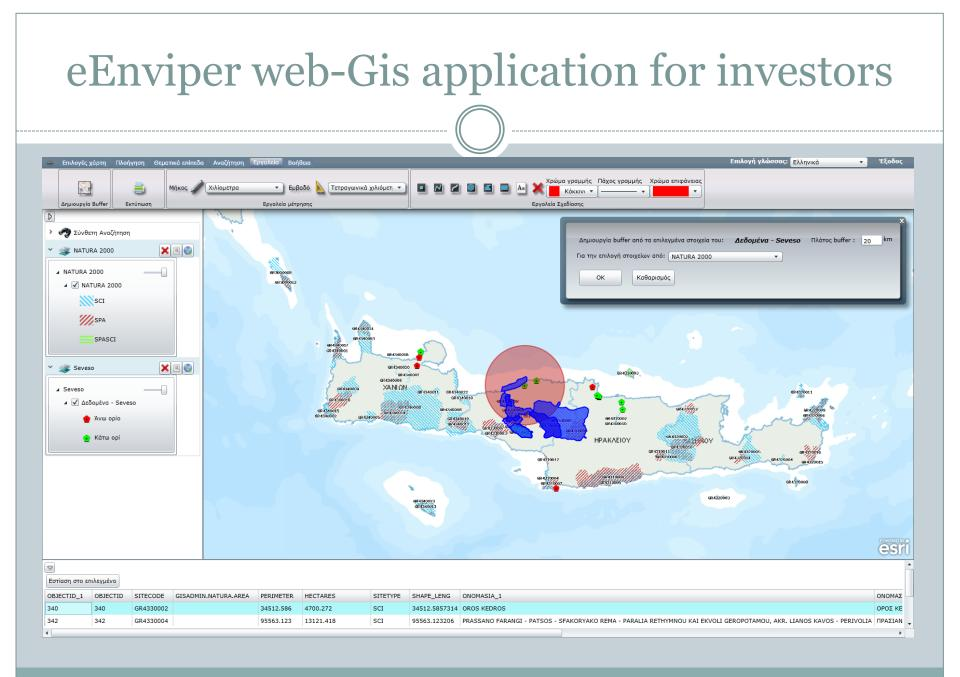
ocation (GIS files)

Public consultation

Pilot test

Pilot test





Flagship Projects -3

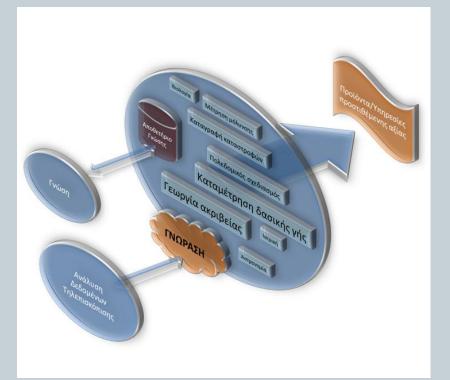
CASSANDRA "A multivariate platform for assessing the impact of strategic decisions in electrical power systems"/ FP7 - ICT



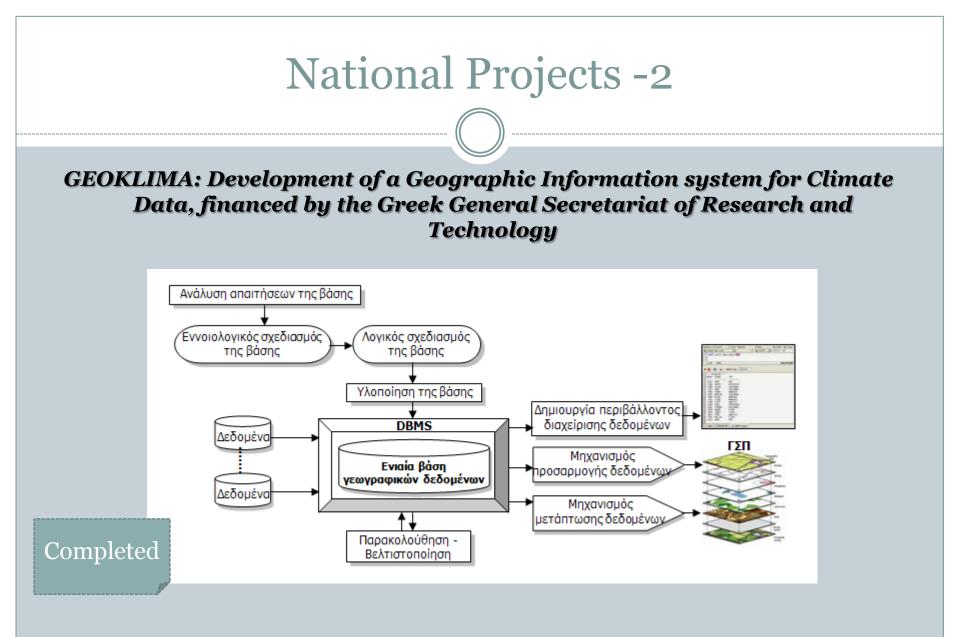
Ongoing

National Projects -1

GNORASI: Knowledge and processing algorithms data-flow development tool for remote sensing data management, financed by the Greek General Secretariat of Research and Technology

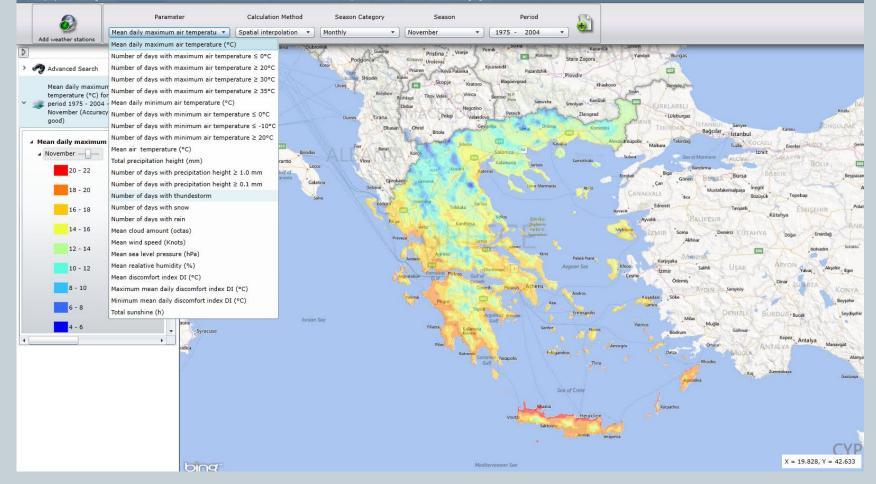






Geoclima web Application

Map Options Navigation Climatic Data Climatic Models Satellite Data Socioeconomic Data Reports Search Tools About Languages

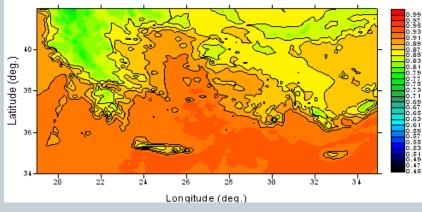


National Projects -3

EDHE: National Network of Solar Energy, financed by the Greek General Secretariat of Research and Technology



CLOUD MODIFICATION FACTOR (CMF, 3 YEARS AVERAGE)



Completed

Experience and other Projects. International Cooperations

- More than 10 European projects
- More than 50 National Projects
- More than 100 Private clients including large companies
- More than 300 Environmental Impact Assessment Studies
- **Greek/China Cooperation** Coordinator: Aerovis, Air Polution Spatial Modelling
- **GSRT-Cooperation 2013** : Green Vineyard, Precision Agriculture for vineyards optimization:
- **ESPA** DEYA Komotinis : GIS and DSS system for water management and telemetry system.
- **Life+ Policy** 2007: Green Drachma, Environmetnal benchmarking.

Current and Future Plans

- No products. Only projects and Services.
- What we do best is:
- Matching & Integrating existing technology
- Collaborating with Research Centers to explore new possibilities
- Support Organizations with Environmental ICT and PM, Consulting,
- Provide evolutionary SW maintenance.
- "Internet of Things" & Crowdsourcing for Environmental Monitoring
- Crowd Management with multi modal sensors & geospatial data
- Social Gamification for Environmental purposes and awareness
- New Ideas for H2020 opportunities.

THANK YOU FOR YOUR ATTENTION Follow us on Twitter and Facebook." :DRAXIS **c**:DraxisEnv

Evagelos Kosmidis, PhD- kosmidis@draxis.gr - Skype: vageliskos